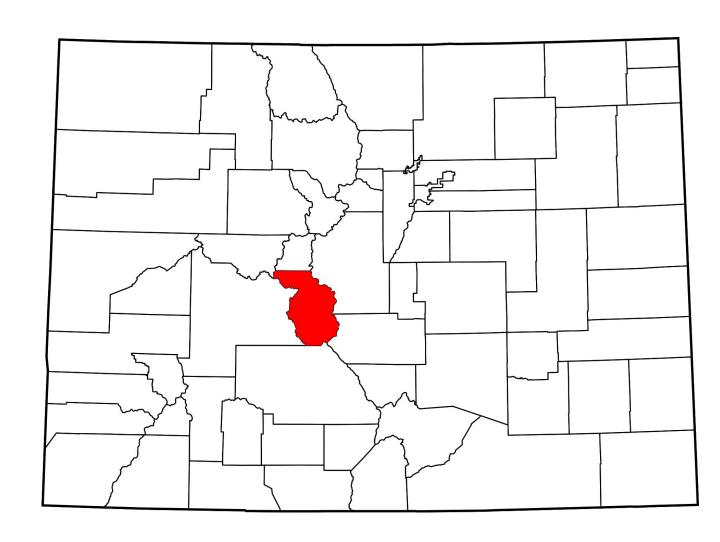
Building Community through Wildfire Resilience

Chaffee Common Ground: Building county resilience in Colorado Chaffee County Commissioner Greg Felt













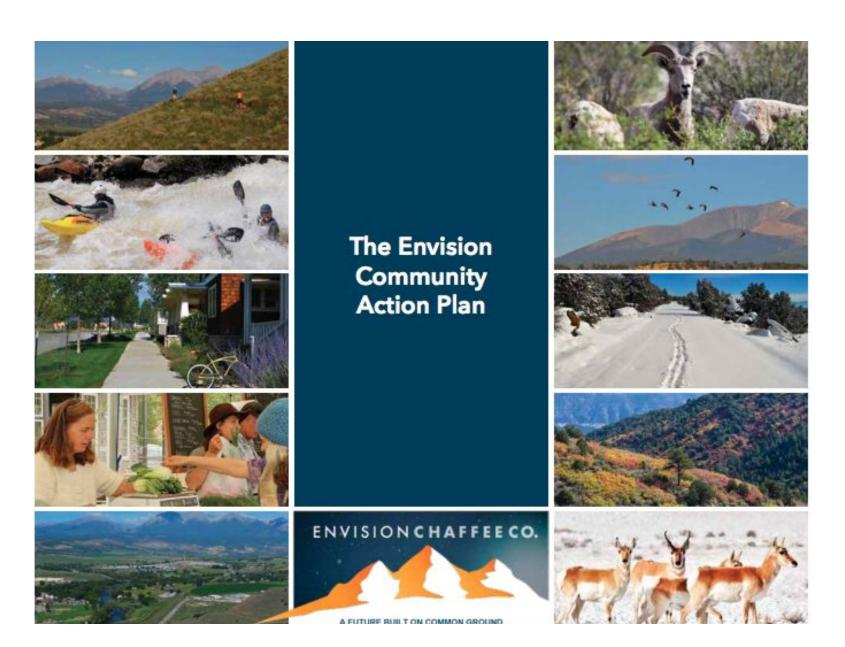




Healthy forests, waters & wildlife

Sustainable agriculture & rural landscapes


... in balance with growth in recreation






Conservation finance measure

- 0.25% sales tax
- Forest Health & Wildfire Resiliency
- Sustainable Agriculture
- Recreation Impacts Management
- Commitment to leveraging our investment



Support what you Love about Chaffee County! Vote YES for Protecting Forests, Waters and Working Lands!

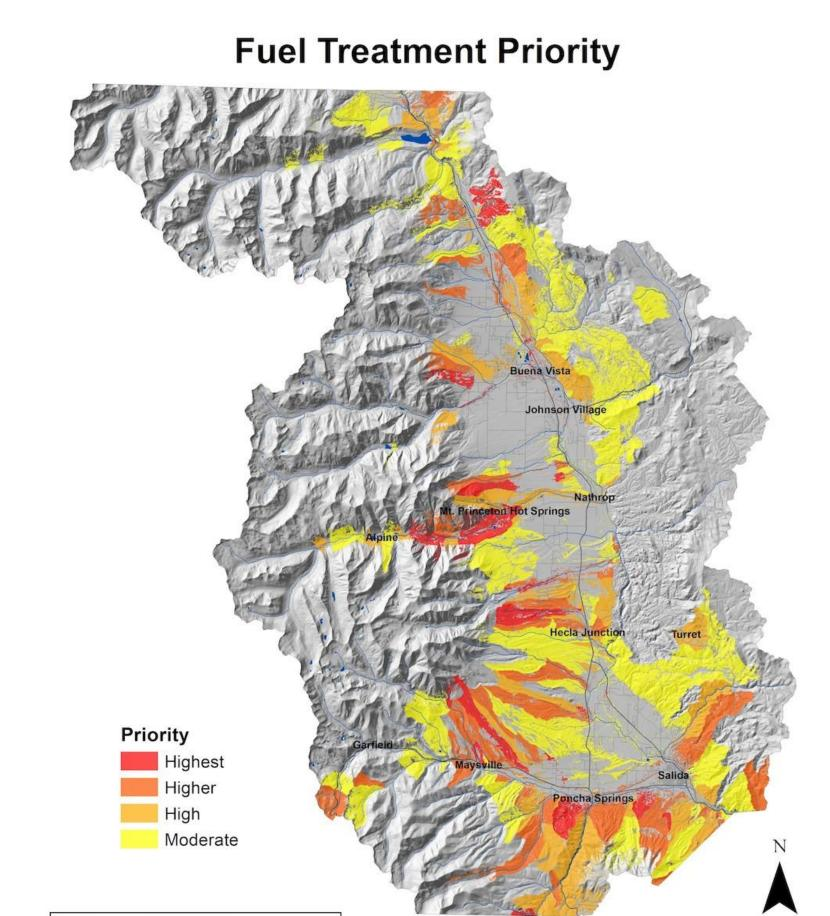






Community Wildfire Protection Plan

- Inclusivity: 35 individuals from 19 organizations
- GIS layering and defining community Values at Risk
- "Bang for the Buck" map
- Treat 5% of the landscape for 50% risk reduction
- 30,000 acres in 10 years



Spatial reference: NAD 83 UTM 13N

NHDPlus, USGS Transportation Dataset

Data sources: Chaffee County Fuel Treatment Prioritization,













Leveraging Community Investment

- \$5M leveraged to \$22M in value by 2026
- Multi-jurisdictional planning for <u>effectiveness</u>





